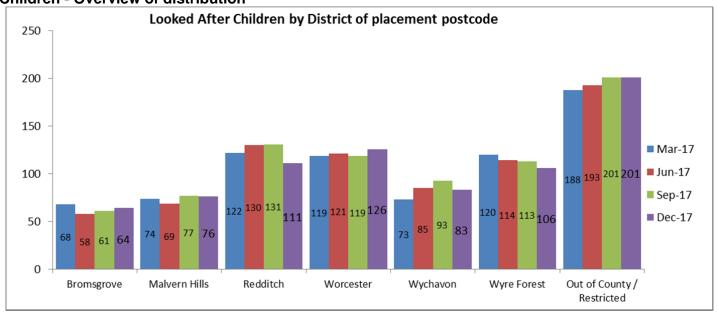
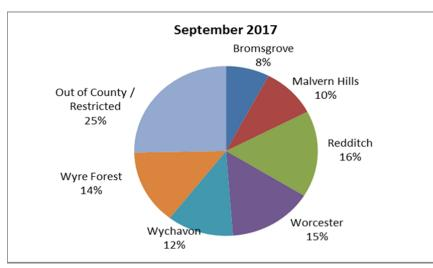
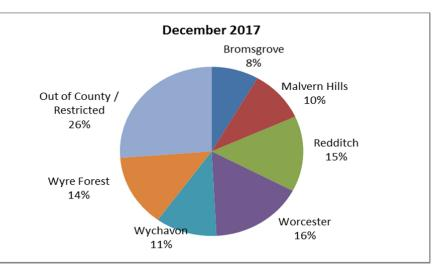
District Profiles

Looked After Children - Overview of distribution

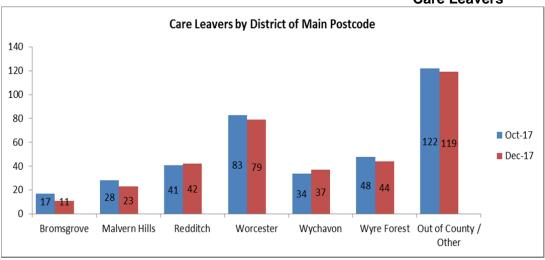


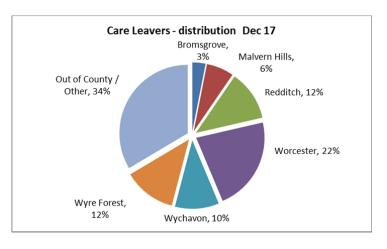




NB Numbers below 10 have been suppressed in charts

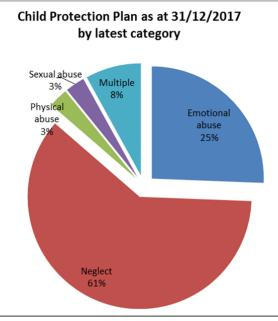
Care Leavers



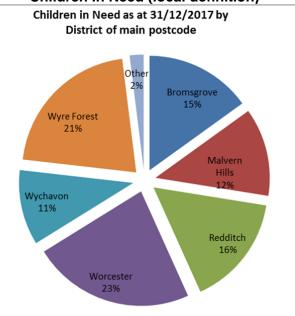


Child Protection Plans

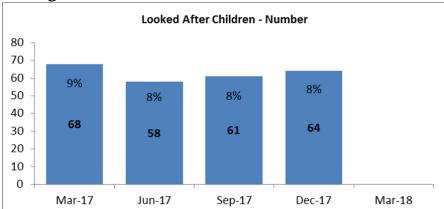
Child Protection Plan as at 31/12/2017 by District of main postcode 2% Bromsgrove 12% Wyre Forest 26% Malvern Hills Redditch 14% Wychavon 15% Worcester 20%

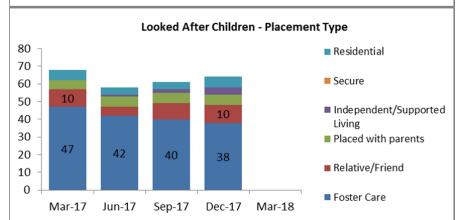


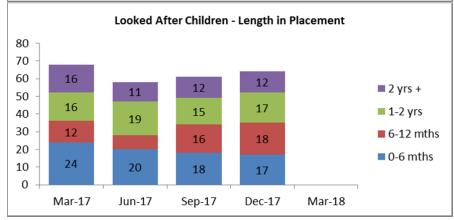
Children In Need (local definition)

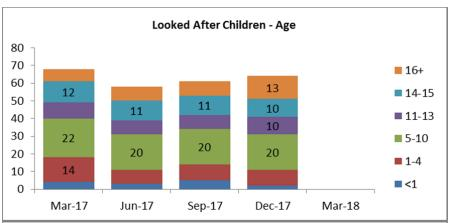


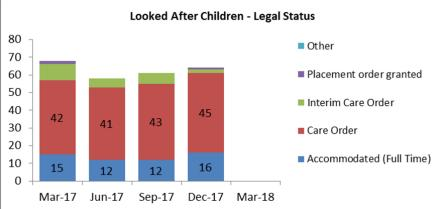
Bromsgrove

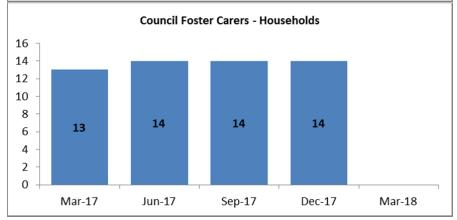


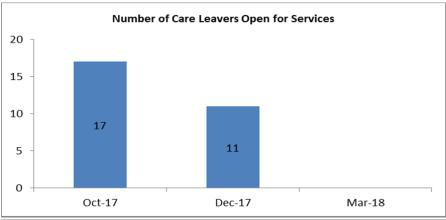


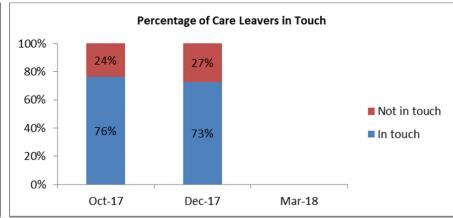


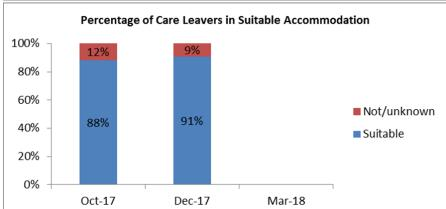


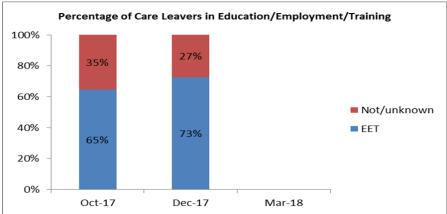


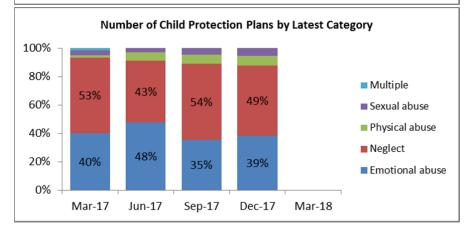


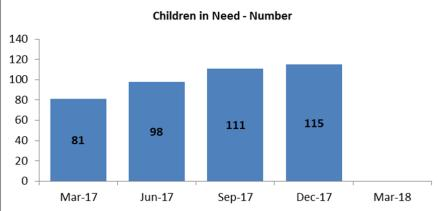




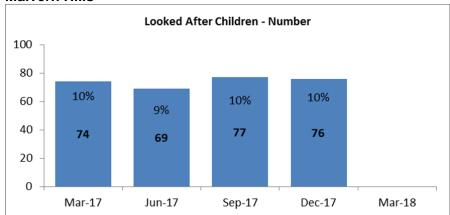


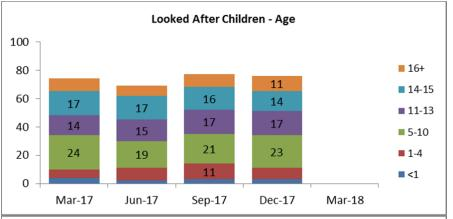


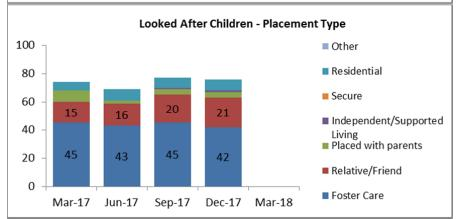


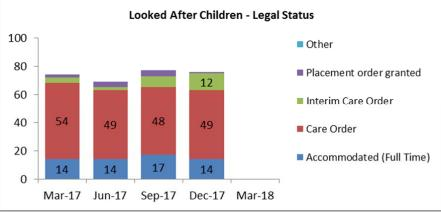


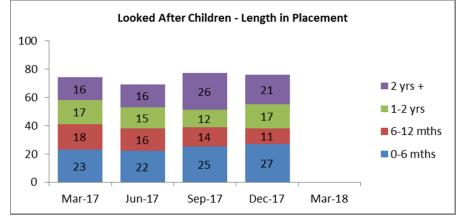
Malvern Hills

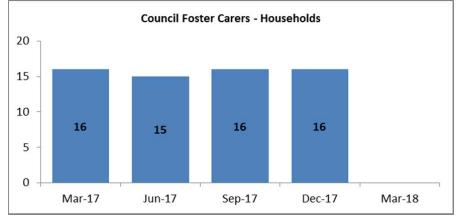


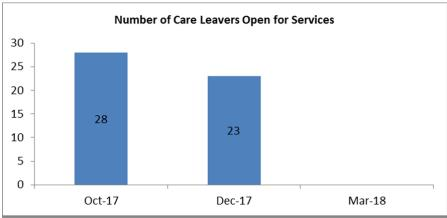


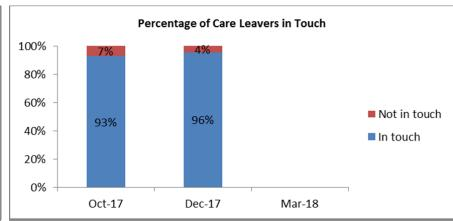


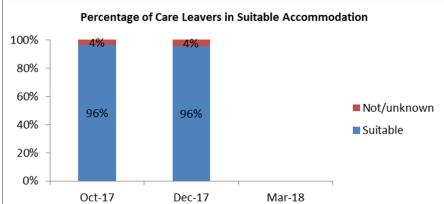


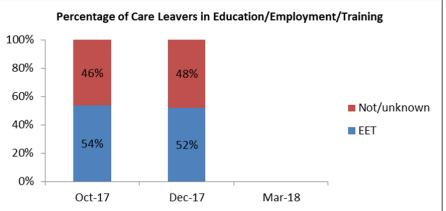


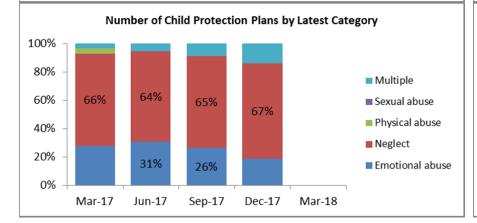


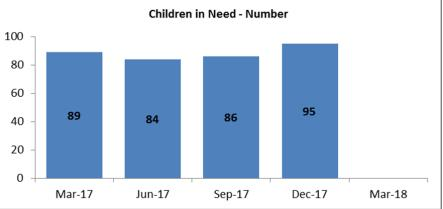




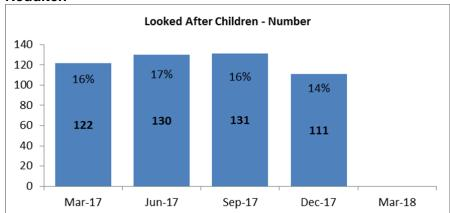


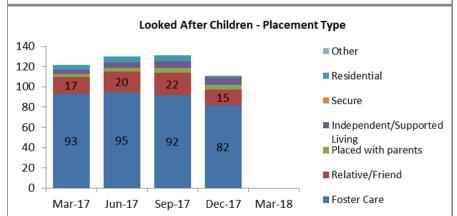


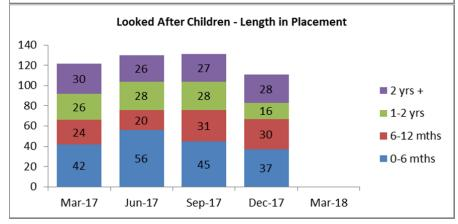


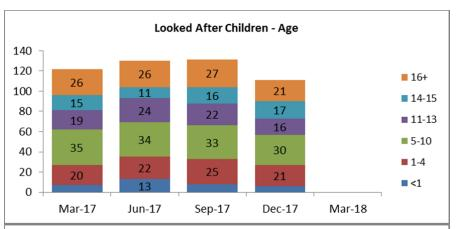


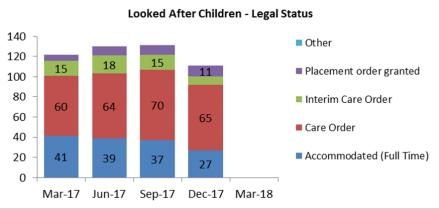
Redditch

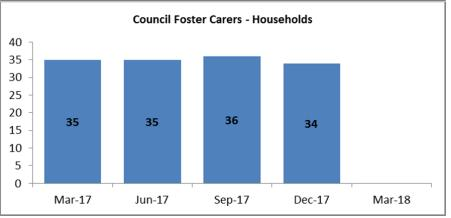


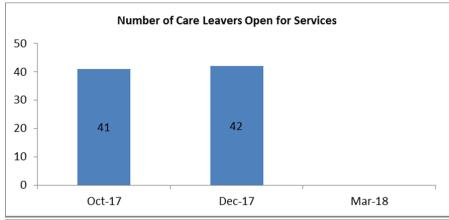


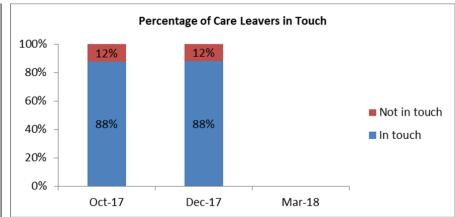


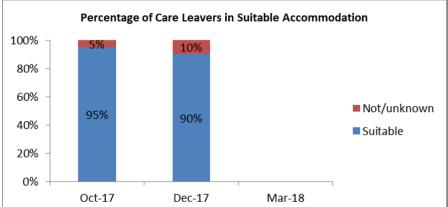


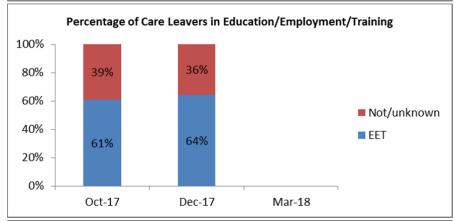


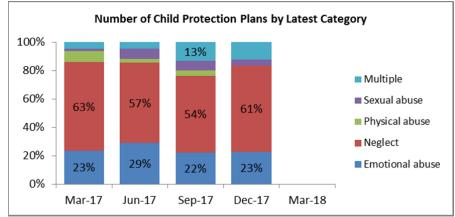


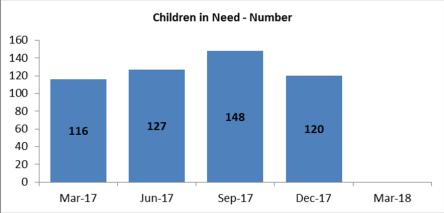




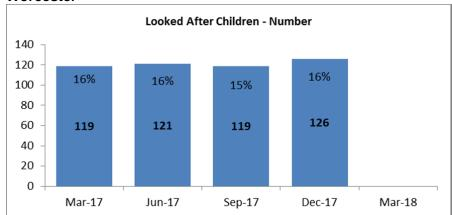


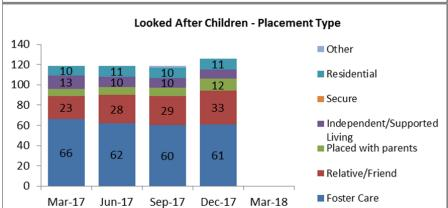


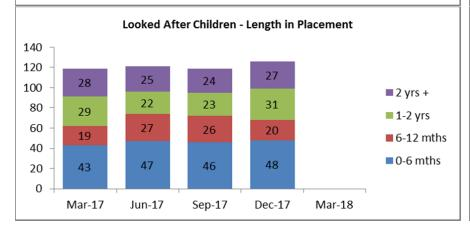


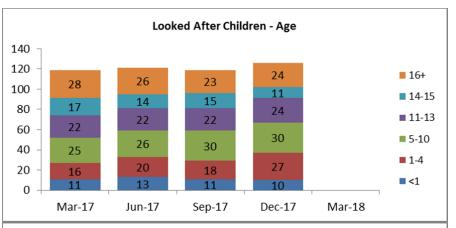


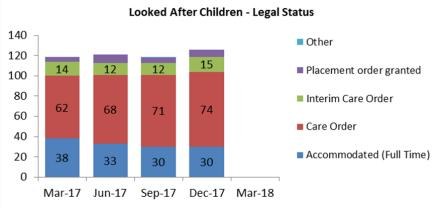
Worcester

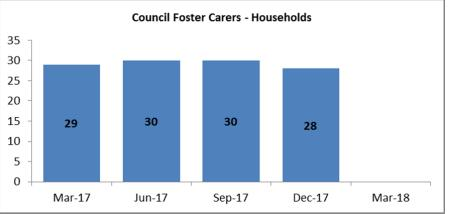


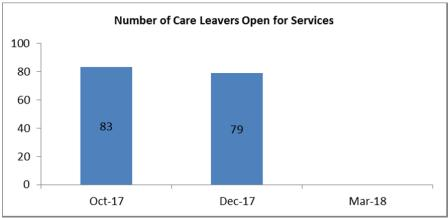


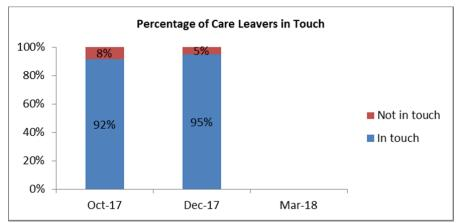


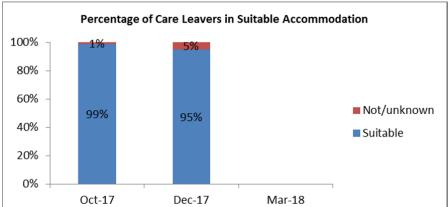


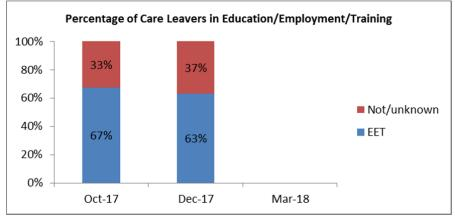


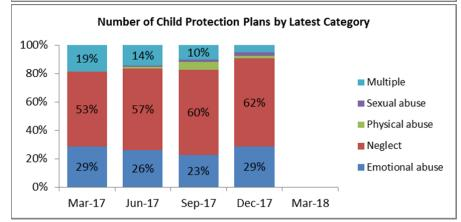


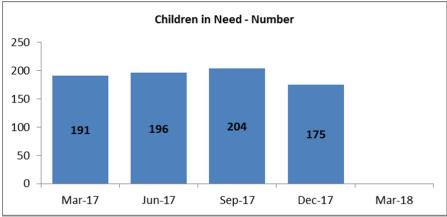




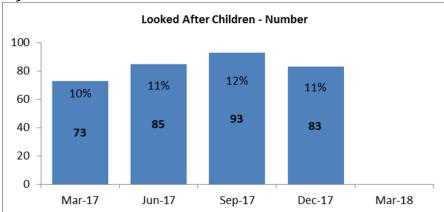


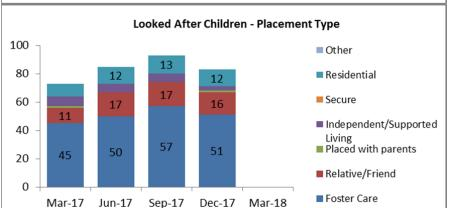


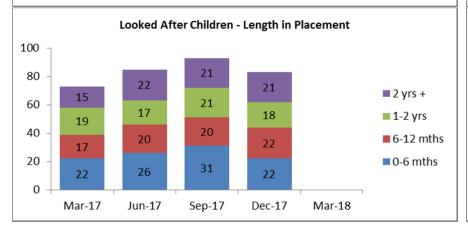


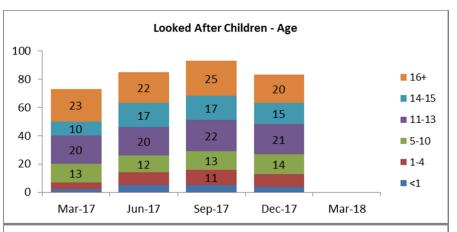


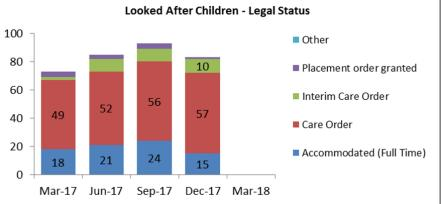
Wychavon

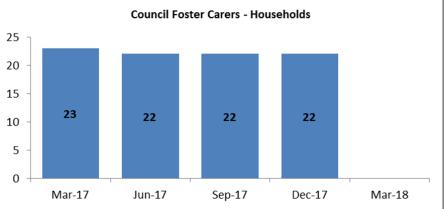


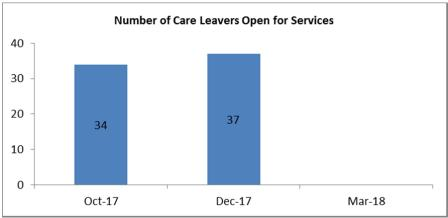


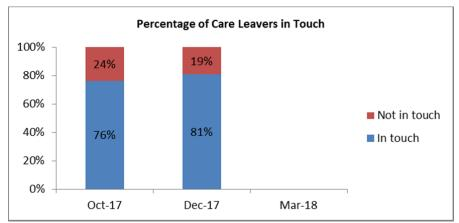


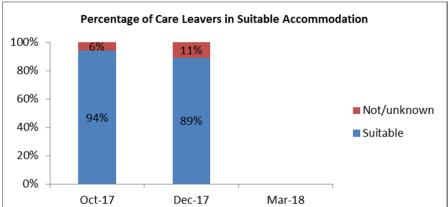


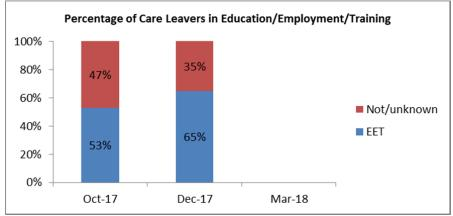


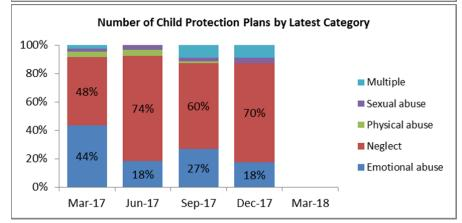


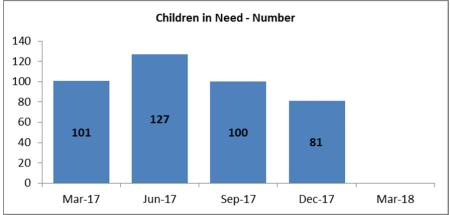












Wyre Forest

